# Course 1: History, Records & Administrative Systems Study Guide

# COURSE DESCRIPTION:

This is an introductory series of videos that establishes the context of the CFedS Program. Topics covered in this course include:

- Brief history of surveying as it relates to the United States
- Cultural Awareness
- History of Indian Land Law
- Bureau of Land Management and Bureau of Indian Affairs structures and records that each may have
- Basics of federal survey authority

# COURSE OBJECTIVES:

Upon completion of this course, students will be able to:

- Review administrative functions, structures, and process of the Bureau of Land Management and the Bureau of Indian Affairs
- Increase awareness of cultural and historical legal issues when working in Indian Country
- Identify records sources for survey projects in Indian Country

# COURSE INSTRUCTOR(S):

Dennis Mouland, Bureau of Land Management

Dominica Van Koten, Bureau of Land Management


Pricilla Wilfarht, Office of the Solicitor

Colleen Kelly, Office of the Solicitor

Ron Applebaum, Bureau of Indian Affairs (Ret.)

# VIDEO LECTURE TITLE:

Introduction to PLSS & Records Sources – Part 2 (16 minutes)



#### Introduction

Hello and welcome to the lecture series on Records and Federal Land Title Records. I'm Dominica Van Koten and I was a previous instructor on the first video also. Today we are talking about specifically federal Title Records, and when we are talking about title records, we are answering the question basically of who owns the land? And where do we find that type of information in the federal records system?

## Title Records

Who owns the land?

#### **Objectives**

Our objectives are that by the end of this lecture you would be able to identify common BLM title records, describe the types of information found on the BLM title records and describe common uses of those title records within the realm of the federal survey process.

# **Objectives**

- Identify common BLM title records
- Describe the type of information found on BLM title records
- Describe common uses of title records within the Federal survey process

The lecture is organized into different examples of different types of documents and the documents that we are going to look at today are **Master Title Plats** or **MTP's**, historical indexes, patents and certificates, and finally executive and secretarial orders. This is not meant to be an all-inclusive list of land title documents, but they are the most common ones that you would use on a regular basis.

## Types of Title Records

- · Title Records
  - MTP's
  - HI's
  - Patents and certificates
  - Executive and Secretarial Orders

#### **Master Title Plats**

So first let's talk about Master Title Plats. A Master Title Plat is a graphic display of the title and land survey actions within a township. And each township has its own Master Title Plat.

It shows the land status of particular parcels and it shows them by serial numbers and or by patents. And when we talk about **land status** in an area, what we are referring to is who has a claim or an application on a piece of land or who owns that land if the parcel has already been conveyed by a patent.

And I would like to talk about serial numbers a little more before we go on. And the serial numbers, any application when it comes to BLM it is immediately assigned a **serial number** and the serial numbers look different depending on the geographic area that you are located but that serial number is assigned to that case and is used to track that case all the way through the BLM processes of **adjudication** or making decisions about the legality of the application and then into the conveyance portion where the patent is actually issued. And the graphic display of the actions that are shown on the Master Title Plat are shown up until the point that that parcel leaves federal ownership.

Once the parcel has left federal ownership the BLM does not maintain information about that parcel. Also, this is a graphic display shown of how title documents and survey documents in a

# Master Title Plats (MTP's)

- · Graphic display of title and survey actions
- · Show land status
- Serial numbers
- Patent numbers
- · Supplemental sheets
- Some state have separate plats for oil and gas status only

township are related and overlap each other. And it is to be used as a tool to quickly identify the survey status or who owns parcels in a township and is not the official record of those actions.

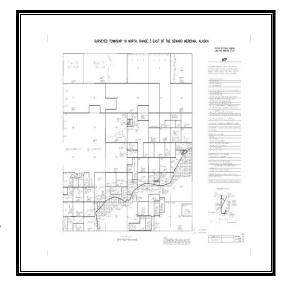
In order to find the official survey information, you go to the official filed survey plats or in order find the land status information; you would go to those files contained about that application.

Master Title Plats can have what we call **supplemental sheets**, and supplemental sheets are sheets that show areas of the township in more detail. Some areas, because you are not able to show the status of that area at a scale that is readable if there is a lot of land status or information in an area, then they will blow that information up and show it on a second sheet and sometimes there are many, many supplemental sheets.

I want to differentiate here for a moment that the difference between a supplement sheet of a Master Title Plat and a **supplemental survey plat**, because we are going to about those later in a later segment. But supplement survey plats are different items altogether and in this case for Master Title Plats you will see supplemental sheets, but they are not a survey document. Also, it should be noted that some states separate Master Title Plat documents that will show only oil and gas status. So you have to get familiar with the records in the area that you are working in to be able to know if you have that type of situation in your area. Let's take a look at an example of a Master Title Plat and I should mention that in your handouts you have a copy of this diagram and it may be easier to read the information on those handouts than on the video.

But I just want to look at the general information that is shown on the document and not specifics at this time. That will be covered in a later segment. So as we look at it you will notice right on the top is the title, and this is giving you the township, range, meridian that this document covers, this Master Title Plat covers.

And also you will notice right up in the right corner, there is a label, MTP, so you can tell that that is the Master Title Plat and the status document for the Bureau. One more area that I would like to mention is the **remarks column** and that is located here and in the



remarks column is information that is related to or applies to the entire township area or special notes.

There is a lot of information that can be contained in there, and it is very important to look at that information first when you pick up the document so that you can know the general specifics about the entire township. If you look at the body of the document, you can see numbers and the designations are always in the middle and the lowest part of the parcel that was conveyed.

So you can see here there is a number, here there is a number. Those are all giving insight into what type of land actions have been taken on that parcel. Whether it has an application pending or whether a patent has been issued and it has left federal ownership.



DIAGRAM A full size version can be found in the Diagram section at the end of this study guide.

And I think I also have, we'll look real quickly at a supplemental sheet for a Master Title Plat cause this township did have a blow up area, and you can right in the title here that it says supplemental of the sections that it is representing. And you can tell that it is a much larger scale.


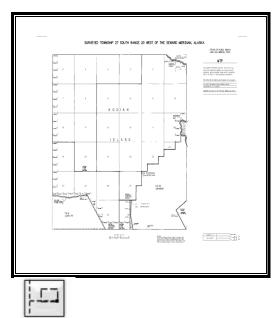


DIAGRAM A full size version of this can be found in the Diagram section at the end of this study guide.

#### Introduction to PLSS & Records System - Part 2

Here is another example of how a Master Title Plat can look and this one shows some areas and we will talk more specifically about the rectangular survey system in another segment. But you can see areas that are not part of a rectangular survey and are surveyed under some another method.



**DIAGRAM** A full size version of this can be found in the Diagram section at the end of this study guide.

#### **Historical Index**

Now we are going to talk about **Historical Index (HI)** and the Historical Index is related to the Master Title Plat and that it shows a sequential record of all the land status and survey actions for a township and it is shown in a tabular format.

The information that you can find on an HI that is not found shown on the Master Title Plat are land actions that have taken place historically because the Master Title Plat will always represent the most current status of a parcel, so if there were multiple applications and maybe some of those applications get rejected or go away for some other reason, that Master Title Plat is going to show the most current status of that parcel and if you want to find out actions that have happened on that parcel before that you would go here to the historical index and it would show all of those land actions that have ever taken place in that township.

## Historical Index (HI)

- Shows sequential record of all land status and survey action for a township
- Tabular format

And I have an example of how they look here, and again, this is in your handouts, and they may be easier to read in your handouts, the particular information.

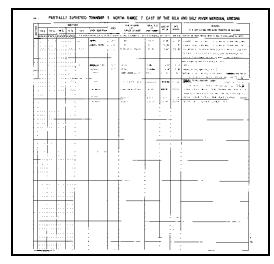
But you can see that it is a tabular format and it gives you the area of the township, the action that has taken place and then tells a little bit about the actions that had happened and it will link you to those serial numbers or patent numbers that have taken place in that area also.

				- 1	181			100 0 000	224 745	v. e	0.77	No. and
401.76	Mr.	44.5	20.5	815	, 286		***	G910 21 MHP	alf. water		23.00	7 f am hand present water to except
5		er rete		1	1000		12.00	10 ml - 10 m 1		W-7 W- T		of the state of th
П				1				1 7mg on 11 may 7mm	1			and the state of the state of the state of
Ш			4.5	100		· - ·		Jan Barren		131		and the second of the second o
Ш	i		F	100	1			A Trad became		: - %		congress of the control of the control of the
Ц			1	1	-		_			- 1		
.								grant protection		* - MX		perhaph a three treatments
1				1		1			ł			
7				1		10			í			
			I	1	l	10		i	lane or			an exercise and a second of the
.						para vari		the life terms.		17.44		proprieta entre monte a recommissorar
4					1		*.*	696 #1 0#156 B		1		
١.					1	I	1	Salter and the Sale				
_	Ŀ.				1	Ι.	_	L				
1	1	Ι –		1	1	1			l .	. 1		
1		l		L:	1	47.14	ALP.	470		1000		
						12.7	~			DOM:		
	<u> </u>	<u> </u>						255		19.42		
1	1.5	255						1:5				
ा				1 .	l		* ·	1	1.1	. Pr. 1		
	3.1		٠.			ļ. ""	**	. ***	l '			
٠,				1							_	
3				1.	l	ŀ						
ř	200			ķ.	l			Contraction of	C reserve	2.6		ners of the
	7. 1		i i	100	l	(55) 5000			l .			
- [			١	Less.		with the	×	44.05.05	100			
- 1		77	·**		l			, 9 . 0 . 5 . 0 . 5				
4		٠.,	Li	11.1				1 1 opti				- 1 - 1 - 1 - 1 - 1 - 1 - 1 - 1 - 1 - 1
1		100				4.		be the country		- 1		C 10 10 To
			⊢		-			accusation of	-1011	4 - 20	Ε.,	a to class
20			1		100.0	1		1	l			
×				100		I		1	l			
		I.:.		2	500	1		1	I		- 1	
4						-				$\vdash$	_	
					1	1		Marie Contra de la		1 1		
. :			l:	****	1		w. e	A Physical Company	mar II			
		200			1	I		1			- 1	
-	_	-	⊢	-	1.	44.00	46	1.00	-			
٠,					1	**	100.0			1000		
. 1	1111		1:::	tiii		124	::d	1 12			- **	7 T
. 1	1.2.		100	11%	1	1		over the second	1 1			
-	_	$\vdash$	⊢	<b>+</b>	l		_	Carlo Carre			_	
			l		1	B. P. Physics	2.0			21 1971		



**DIAGRAM** A full size version of this can be found in the Diagram section at the end of this study guide.

This is the second sheet to that historical index. Some of them can be quite lengthy depending on the amount of land actions that have happened in that township.





**DIAGRAM** A full version can be found in the Diagram section at the end of this study guide

#### **Patents**

And now we are going to talk about **patents**. I have mentioned patents already but now we want to really define what is a patent. And a patent is a federal deed. It is a deed that is issued from the federal government that conveys title to that parcel to another individual or entity. It can be recognizable on the Master Title Plat by its patent number.

One thing to remember when you are looking at patents is that you need to be careful and read exactly what was being conveyed at the time of that patent. Because they may have split estates, the patent may only convey the surface estate or only convey the sub-surface estate, depending on the laws that allowed or called for that conveyance. And the patent is going to be the origin of the title for that parcel conveyed.


If the land began as federal land, public domain land, that patent is going to be the first action that happened in the sequence of title actions on that parcel for its entire history.

I have an example of a patent here and this, again, is in your handouts that you can look at and see the information more clearly.

But it states at the top the information about the parcel being conveyed and it is always signed by the appropriate official at the time that the patent was issued and then at the bottom it gives you the patent number. And that patent number that will be shown on the Master Title Plat that will link you back to these official documents.

### **Patents**

- · Federal deed
- Recognizable by numeric designation on MTP
- · May have split estate
- · Origin of title for parcel conveyed



#### **Certificates**

Another type of title document that I am going to briefly talk about are **certificates**. And there two different instances in history when the BLM has used certificates for conveyance descriptions. The historical use was that certificates would be issued before patent to show our intent to convey that parcel. But then would be followed up by a patent at a later date.

And the current use is in Alaska and the title that is conveyed to individual native persons in Alaska is what we call a restricted title and those restricted title documents are called **certificates of allotment**. So that is the second time that we use that certificate. But the reality is that certificate of allotment is a type of a patent document but it represents a restricted title in that document and that title is restricted and administered by the BIA.

## Certificates

- Historical use: issued before patent to show intent to convey
- Current use: in Alaska the restricted title to Native Allotment parcels are conveyed by certificate of Allotment

#### **Orders**

I am also going to mention **Executive and Secretarial Orders**. Because they will show up on Master Title Plats and can and do affect the land status and the land actions that can happen on a parcel. Executive and Secretarial Orders were issued to reserve certain lands for federal uses and there could be many federal uses that they would be reserved for.

Some common ones could be lighthouses, or military reserves or even FAA reserves for air navigation sites. The Executive and Secretarial Orders will be available in the Public Information Centers or public rooms at each BLM state office.

And all of these documents that we have been talking about Master Title Plats, historical indexes, patent documents, certificates and Executive and Secretarial Orders you would find located at the appropriate BLM state office for the area you would be working in. Some offices may have these documents on line and that would just depend on each individual office and you would have to find out if the area you are working in has these documents available on line.

#### **Executive and Secretarial Orders**

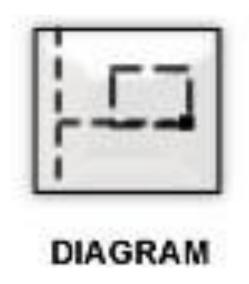
- Issued to reserve certain lands for Federal uses
- Available in Public Information Centers at each BLM state office

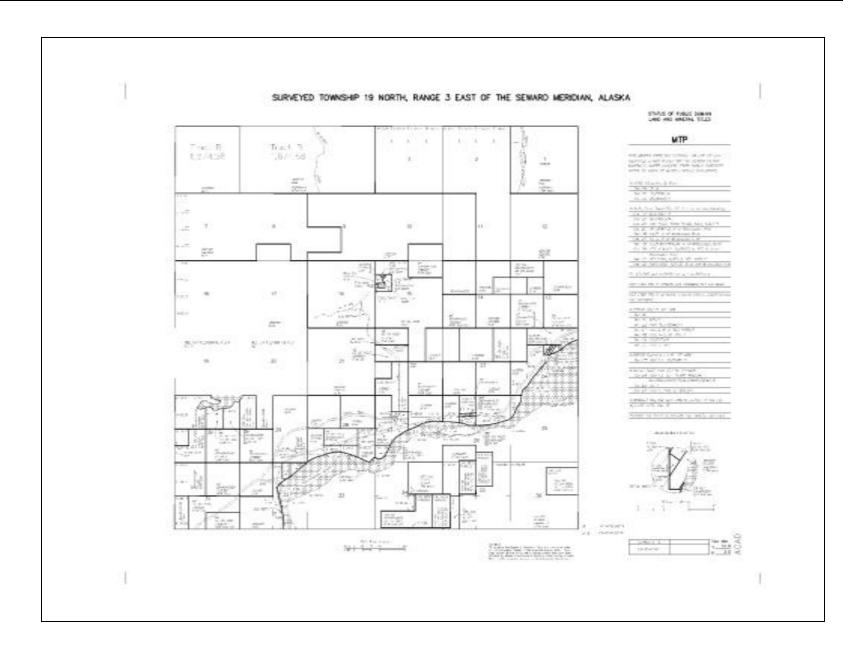
So in conclusion, The Master Title Plat is a graphical representation that shows land and survey actions of the BLM. And remember that it is not the official document that made those actions, but it is a graphical representation that can be used as a tool for quick land status and survey status actions. Federal status documents can be found at the BLM state offices or Public Information Centers also known as public rooms.

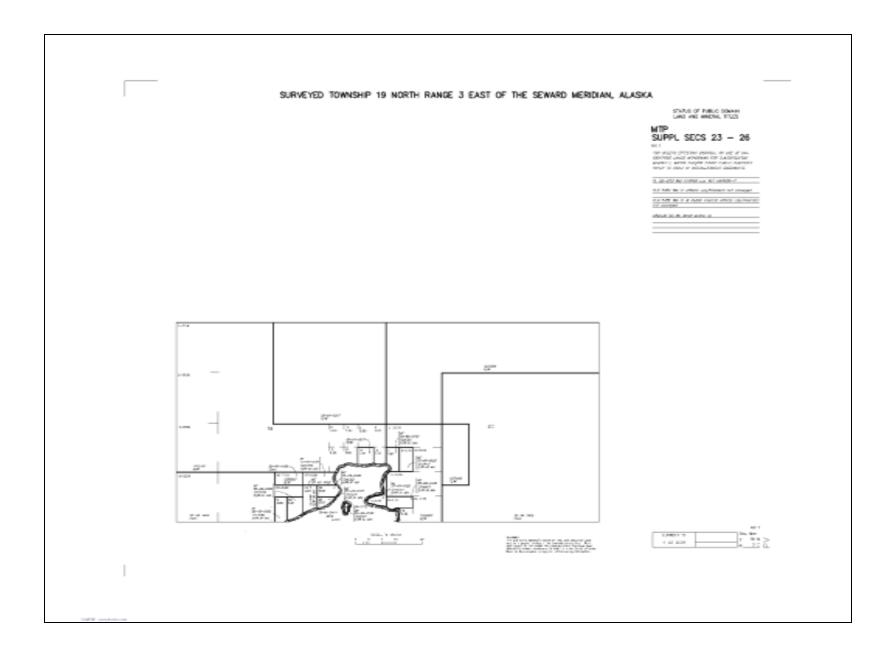
And the status of parcels can affect the way that we survey so these title documents are going to be an important part of the information that we want to have with us when we are surveying in an area that contains federal boundaries.

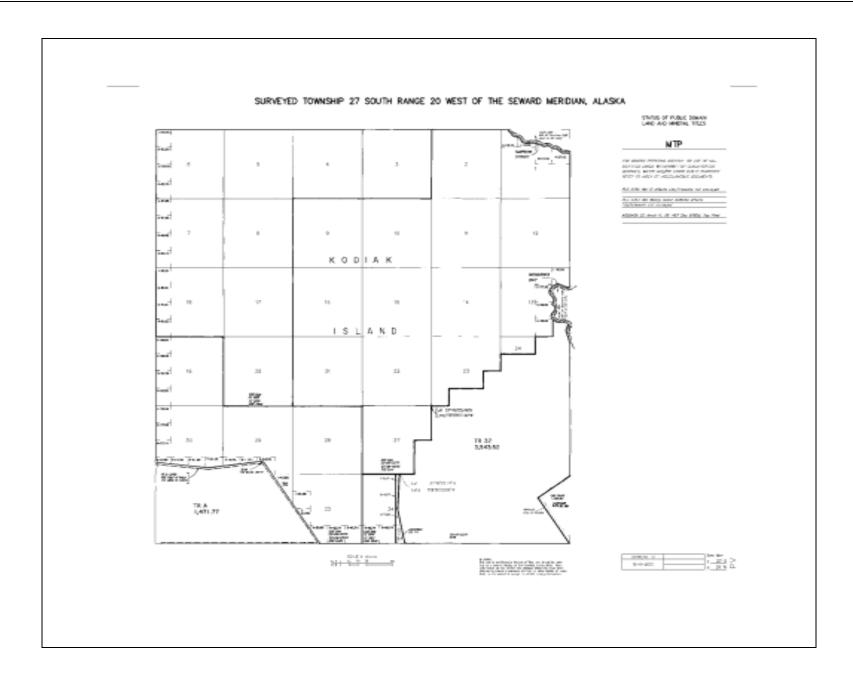
#### In Conclusion

- The MTP is a graphical representation that shows land and survey actions of the BLM
- Federal status documents can be found at the BLM state office public information centers
- The status of parcels can affect the way we survey









X X X X X X X X X X X X X X X X X X X	_	NW	_						5 N <b>O</b> F	KIND OF ENTRY	SERIAL FILE	DATE OF	DATE	- REMARKS -
	SE N		4	sw /	4	SE !	4 LOTS	OTHER DESCRIPTION	ACRES	PURPOSE OF ORDER	ORDER NUMBER	ACTION	POSTED	E. G. DATE CLOSED, TERMINATED, REJECTED OR RESCINDED
X X X X X X X X X X X X X X X X X X X	Т	ENWS	w SE	E NWS	SE N	ENWS	SE FOR ORDERS	EFFECTING DISPOSAL OR U	SE OF UNIDENT	TIFIED LANDS WITHDRAWN FOR CLASSI	FICATION, MINERALS,	WATER, AND/OF	OTHER PUBL	IC PURPOSES, AND INDIAN TREATIES, REFER TO INDEX OF MISCELLANEOUS DOCUMENTS
X X X X X X X X X X X X X X X X X X X	-	ENT	RE T	OWNSHIP	П	П		13N IE		SO Temp, Wdl, Rlo Verde Forest				Changed to RIo Verde N.M. Act 3/4/1907; Enlget, Proc. 795 1/13/1908; Proc. 10/7/
X X X X X X X X X X X X X X X X X X X	4	1	Н	11	14	11	-		X-0-1	Res.		12/14/1901		Trfd, to Tonto N.F. Proc. 1672 8/14/1923;
X X X X X X X X X X X X X X X X X X X	+	ENT	RE 10	WISHEP	Н	++	-	19N 22W		SO Temp, Wdl, Salt River Sur,		7/2/1902		Pt.Rew. S0 1/22/1986; Rev. 0. 1/20/1956;
X X X X X X X X X X X X X X X X X X X	+	+	++	++	+	++		M&B See Remarks		SO Temp, Wdl, Salt River Prof.		12/14/1904	-	A strip of land I ml. wide on each sideoof Verde Rieer; IIN 5E; Pt. Rev. SO 1/22/
X X X X X X X X X X X X X X X X X X X	+	₩	++	++-	+	++	+				直接	6836.0	-	0. Inter, 5/19/1964; 0. Inter, 12/4/1967;
X X X X X X X X X X X X X X X X X X X	+	+	++	++	H	++	1	M68; See Remarks		Proc. Enight, Tonto N.F.	795	1/13/1908	-	Part lying E. of Rio Verde River; 7N 6E;
X X X X X X X X X X X X X X X X X X X	+	Ħ	11	+	Ħ	+		All						
X X X X X X X X X X X X X X X X X X X	$\top$	Ħ	Ħ	T	Ħ	Ħ		All					1	
X X X X X X X X X X X X X X X X X X X	T	Ħ	$\top$		$\Box$			A11		SG	Act of Cong.	6/20/1910		Title to State to fix on approval of survey; subj. to prior rights;
X X X X X X X X X X X X X X X X X X X								MSB: See Remarks		Proc. Eniget, Prescott N.F.		10/7/1910		Pert lying W. of Rio Verde River; 16N 1E; Trfd, to Tonto N.F. Proc. 1672 8/14/192
X X X X X X X X X X X X X X X X X X X								HES 512	160.00	SO Rev. Salt River Sur. SO				100 100 100 100 100 100 100 100 100 100
X X X X X X X X X X X X X X X X X X X	1									7/2/1902; Selt River Proj.				
X X X X X X X X X X X X X X X X X X X	1			1		11				SO 12/14/1904		1/22/1916		
X X X X X X X X X X X X X X X X X X X	4	1	$\Box$	++	$\Box$									
X X X X X X X X X X X X X X X X X X X	+	H	$\Box$	++	H	11	-							
X X X X X X X X X X X X X X X X X X X	+		+		$\mathbf{H}$	11	1	HES 512	157.37	HE Pat.	708802	9/27/1919		
X X X X X X X X X X X X X X X X X X X	×	×	×	×××	×	×	H	85 13N	560,00	IL Base	55	3/22/1922		
X X X X X X X X X X X X X X X X X X X	+	1	++	11		11,	×	M. IV.	80.00	IL Base	61	8/21/1922		
X X X X X X X X X X X X X X X X X X X		١,		XXX	1×	X	×	175 9E 165 19E	320,00	IL Base	64	10/25/1922		
X   X   EN	1	11	1	11	+	11		A11; IIN 3E	640.00	IL Bese	65 83	11/10/1922 5/6/1925		
X   X   EN	1	H	11	11		11		16S 23E	40.00	IL Base	87	11/7/1925		
X   X   EN	1							All				11,7/1343		
X   X   EN								All						
X   X   EN	T				$\Box$			All						
X   X   EN	1					11		A11		sa	Act of Cong.	1/25/1927		Extends Act of 6/20/1910 to Min, lands; subj. to prior rights;
EN EN EN X X X X X X X X X X X X X X	×	1	$\sqcup$	11	1	x >	×	3N 6E	320.00	0, Wdl. Central Ariz, Proj.		3/17/1952		0. Intpr. 5/19/1964;
EN E	1,	,	×	++	Н	++	-	SINWINWI, NINWISWI						
EN E	×	Н	Н	++	Н	++	H	N-N-SE-1 18N 6E	360,00	PLO Wd1, F,S, Rec, Area	1161	6/6/1955		
X X X X X X X X X X X X X X X X X X X	+	ENTI	RE TO	WNSHIP	H	++-	+	TIN IE		O, Rev. Selt River Broj.				
X X X X X X X X X X X X X X X X X X X	+				+	++	H			50 7/2/1902		1/20/1956		Open to Entry 3/12/1956;
x x x x x x x x x x x x x x x x x x x	+	ENTI		MNSHIP	1	11		13N 4E		0. Opening to Entry		3/12/1956		Eff. 4/17/1956, 10AM;
x x x x x x		ENTI		INNSHIP	+			4N 7E 6N 7E, 2N 9E	320,00	Determination Area Pt 167 Apin,Wdl,Recl, Salt River Proj,	AR-026074 AR-032165	7/5/1960	7/7/1960 3PH	Det. Comp. 3/26/1963;
x x x x x x x x x x x x x x x x x x x	x ,	I X	×		Η.		x 1 thru 6	Jn /L, an 3E	320,00	rym. Hul. mesi. Selt River Proj.	AR-032165	12/14/1962	12/17/1962	PLO 3930 2/2/1966;
x x x x x x x x x x x x x x x x x x x	×	x >		××	x ,	×	x I thru 8							
x x x x x x x x x x x x x x x x x x x	,	×	×			××	× 1,2,3							
x x x x x x x x x x x x x x x x x x x	×				,		× 1,5,6,7,8,10,1							
x x x x x x	1,	x x	×	x x	x	××				O, Intpr. Temp. Wdl. Salt River				
x x x x x x x	1	H	$\Box$		$\perp$	1				Proj., SO 12/14/1904 & O. Wd1.				
x x x x x x x x	+	H	11	++	+	1	-			Central Ariz, Proj. 3/17/1952		5/19/1964		
x x x x x	1	××	1	××	×	++		4N 7E	240,00	FX Pet.	02-65-0101	5/11/1965	5/11/1965	
×	××	x x	×	+	H	+	-	wester road and	320,00	PLO Wdl, Recl, Salt River Proj.	3999	2/2/1966		
×	+	+	+	+	+			HES 512; 12N 4W	128,36	IL Base	346	6/3/1966	6/7/1966	
	×	+	1	×	××		×	9N 7M	280,00	IL Base	372	6/5/1967	6/6/1967	Service-los
++++	+	+	+	++	+	+	19 52 51 52	Tr. 37	159.99	FX Pet.	02-68-0008	7/25/1967	7/25/1967	(A 185)
	1		1,1				1 thru II	40N 16W	210.35	IL Base	389	9/13/1967	9/14/1967	
1 X X	T*	××	1×1,	××	×	××				O, Intpr. SO Temp. Wdl. Salt				
	-	H	+	1	H	++		Tp.Deficiency; 22N IIE	21,29	River Proj. 12/14/1967	412	12/4/1967	2/2/1968	

×		_				UBDIVI	SION		ACRES	KIND OF ENTRY	SERIAL FILE	DATE OF	DATE	— REMARKS —
ECTION	NE 1/4	_	NW 1/4	sw /	70.0	SE ¼	LOTS	OTHER DESCRIPTION		PURPOSE OF ORDER	ORDER NUMBER	ACTION	POSTED	E. G. DATE CLOSED, TERMINATED, REJECTED OR RESCINDED
s	NE NWSW	SE NE	NWSW SE	NE NWS	M SE NE	NW SW SE	FOR ORDERS	39 5300			T	T		IC PURPOSES, AND INDIAN TREATIES, REFER TO INDEX OF MISCELLANEOUS DOCUMENTS
31	+	×	×	+++	+	++	1,2	Here the state of	169,56	FX Apin.	A-22116	6/23/1986	2/11/1988	
31	××			-	++	× × ×	I thru 3	SEMMENEE, NESWENEE	40,00	FX Apln.	A-22117	6/23/198	2/11/1988	
31	× ×	- ×	*	+++	++	XXX	I thru 3	+		PertRev. of Rec1. Project Wd1.	A=12954	1/12/1987	3/23/1987	
		+	-	1	++	-								389,06 acres of national forest lands currently classified for exchange. After
-	+	+	+++	+++	+	++		and the same of the same of				_	-	revocation of the withdrawal, the underlying lands will remain segregated from
33	+	+	+++	+++	++	++	0000	atautast atatastast		2020				entry by a pending Forest Service exchange application.
31		×		1	++	-	1.2	MANUFACT NEWSETHING	139.56	FX Pet.	02#88-0016	12/16/1987		
31	+	+	-		+		- 22	See Remarks See Remarks	35.00	FX Pat. Forest Exchange Application	02-88- <b>9916</b> AZA-24517	12/16/1987 4/30/1990	2/12/1988	SINWINE, NEISVINE, NIMWISVINE; (A-22117)
31	+++	+	-	+++	+	*	3	See Hellerks		Person Carronge Application	AZA-24517	4/30/1990	5/2/1990	Simistinut, Sistinut, Simulsvintt, Sistinut, Ninisisti, Nagrapases lands from the public land laws and mining laws except the mineral leasing laws. \$69.10 term. \$4.79.1981
31		+		1			,	See Remarks	174.50	Manager Manager State Control of the			-	State of the state
31		+				2 2	,	see Kernerks	174.50	Forest Exchange Application	AZA-24517-A	194/1941990	2/15/1991	
,.		+				× × ×	1	See Remarks		Forest Exchange Application	AZA-25291	4/26/1991	12/16/1991	public land laws and mining laws except the mineral leasing laws. 10/18/1961; Sinistinum, Sistinum, Sinistinum, Sinistinum, Sistinum, Sistinum, Sinistinum, Sinist
31		+				A   X	, ,	ace neserks		Torest Exchange Application	ALA-25291	7/20/1991	12/10/1991	laws and mining laws except the mineral leasing laws. Seg. to term. 4/25/1993;
31		+				++		See Remarks		Patent (FS)	02-92-0007	12/5/1991	12/16/1991	Sinwiswine, swiswine, Sinjecthwi, Siseinwi, Nulmwise, Ninjewinwise; (AZA-252
21		+				× .	3	See Remarks		Patent (FS)	02-92-0007	12/5/1991	12/16/1991	SEESWENEE, EENWESEE, SENESWENWESEE, SESWENWESEE; (AZA-25291)
71		+								rataile (tra)	02-32-0000	12/3/133	12,10,1331	actualists comforts administrate administrate (very state)
						11			100000000000000000000000000000000000000					
		$\top$												
		$\top$												
		Т												
												G.,		
	$\perp$	$\perp$				11								
	411	+		1		11								
_						-								
	-	1	-			4								
	+													
		+	-	++	$\square$	++								
		+				4								
	+	1	-			-								
	+++	+		1	$\Box$	++								
	+	+		11	$\mathbf{H}$	+		-						
	+	1				++								
_		+			111									
	+++	-	-	-		+								
$\dashv$	+++	+	-	-	+	++								
	+H	+	-	-		-	-							
	+++	+			+	++								
-	+	+			+	+		1						
	+++	$\perp$	-			++								
-	+++	1		-		++								
$\Box$	+++	+	-		Ш									
					111									